

RegioStaR Regional Statistical Spatial Typology for Mobility and Transport Research



Regional Statistical Spatial Typology for Mobility and Transport Research

regional statistical regional type RegioStaR 2	1 urban region		2 rural region	
differentiated regional statistical regional type RegioStaR 4	11 metropolitan urban region	12 regiopolitan urban region	21 rural region close to an urban region	22 peripheral rural region
regional statistical spatial type RegioStaR 17 combined regional statistical spatial type RegioStaR 7	111 metropolis	121 regiopolis	211 central city	221 central city
	112 large city			
	113 medium-sized city	123 medium-sized city	213 medium-sized city	223 medium-sized city
	114 urban area	124 urban area	214 urban area	224 urban area
	115 small-town area, village area	125 small-town area, village area	215 small-town area, village area	225 small-town area, village area
	71 metropolis (111)		75 central city (211, 221)	
	72 regiopolis and large city (112, 121)			
	73 medium-sized city, urban area (113, 114, 123, 124)		76 medium city, urban area (213, 214, 223, 224)	
	74 small-town area, village area (115, 125)		77 small-town area, village area (215, 225)	



Regional Statistical Spatial Typology for Mobility and Transport Research - Typology of Municipalities

regional statistical typology of municipalities RegioStaR Gem7

```
1 metropolis (111)
```

2 regiopolis (121)

3 large city (112)

4 central city (211, 221)

5 medium-sized city (113, 123, 213, 223)

6 urban area (114, 124, 214, 224)

7 small-town area, village area (115, 125, 215, 225)

combined regional statistical typology of municipalities RegioStaR Gem5

```
1 metropolis (111)
```

2 regiopolis, large city (112, 121)

3 central city, medium-sized city (113, 123, 211, 213, 221, 223)

4 urban area (114, 124, 214, 224)

5 small-town area, village area (115, 125, 215, 225)



Regional Statistical Spatial Type

(RegioStaR 17)

Urban Region

Metropolitan Urban Region

■ Metropolis

■ Large City

■ Medium-sized City

■ Urban Area

Small-town Area, Village Area

Regiopolitan Urban Region

Regiopolis

■ Regiopolis

■ Urban Area

Small-town Area, Village Area

Rural Region

Rural Region close Peripheral Rural Region to an Urban Region

Central City
Medium-sized City
Urban Area
Small-town Area, Village Area

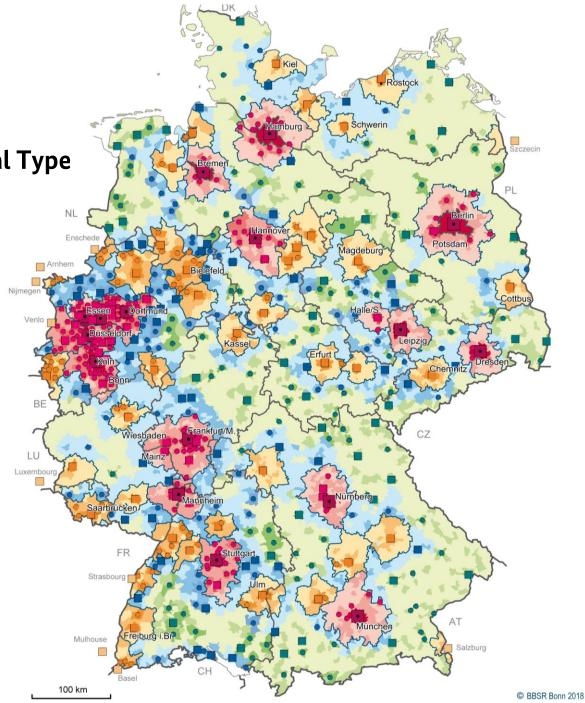
Central City

Medium-sized City
Urban Area
Small-town Area, Village Area

Border of Urban Region

Large City close to the German Border with Urban Regional Interdependencies

geometrical basis: association of municipalities 31.12.2015 © GeoBasis-DE/BKG basic concept: BMVI processing: A. Milbert / BBSR





Combined Regional Statistical Spatial Type

(RegioStaR 7)

Urban Region

- Metropolis
- Regiopolis, Large City
- Medium-sized City, Urbanised Area
- Small-town Area, Village Area

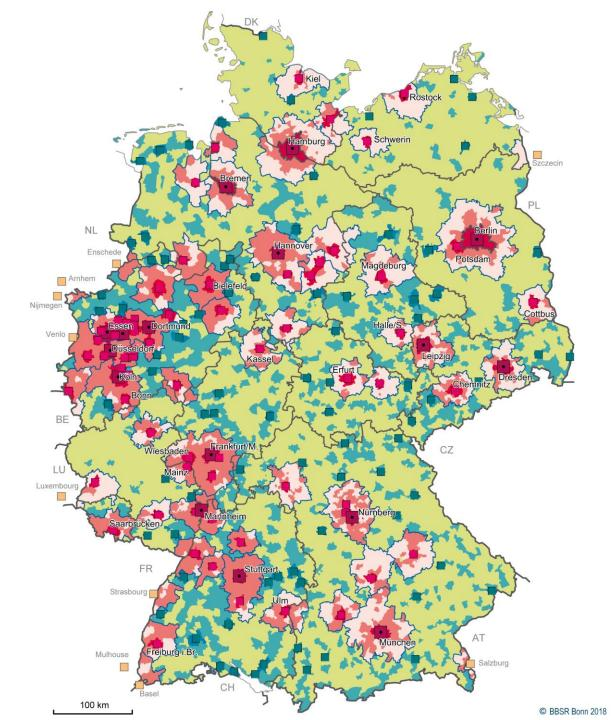
Rural Region

- Central City
- Medium-sized City, Urbanised Area
- Small-town Area, Village Area

Border of Urban Region

Large City close to the German Border with Urban Regional Interdependencies

geometrical basis: association of municipalities 31.12.2015 © GeoBasis-DE/BKG basic concept: BMVI processing: A. Milbert / BBSR







Regional Statistical Type of Region

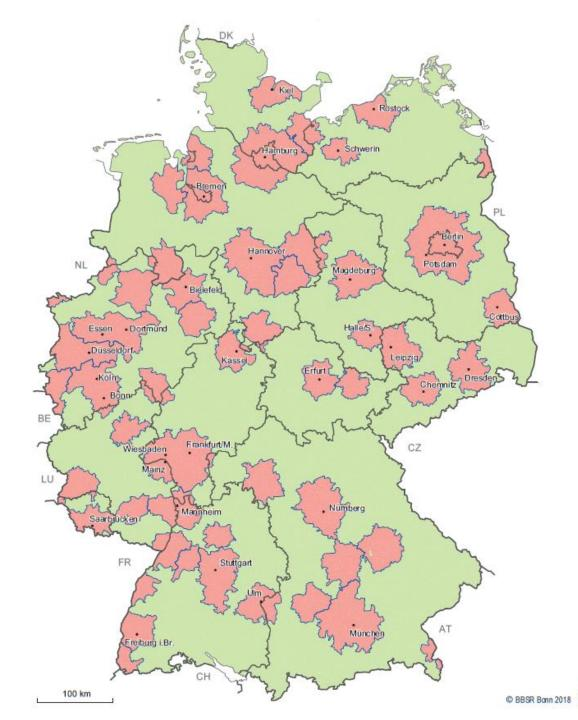
(RegioStaR 2)

Urban Region

Rural Region

Border of Urban Region

geometrical basis: association of municipalities 31.12.2015 © GeoBasis-DE/BKG basic concept: BMVI processing: A. Milbert / BBSR



Contact

Federal Ministry of Transport and Digital Infrastructure (BMVI)

Division G 13 "Forecast, Statistics and Special Surveys" Robert-Schuman-Platz 1 D-53175 Bonn

Markus Sigismund Tel. +49 (0)228 300-2441 E-Mail: statistik@bmvi.bund.de